







G12A-01 - Status of DORIS contribution to ITRF2013

<u>Guilhem Moreaux</u>, Frank Lemoine, Laurent Soudarin, Pascal Willis, Petr Stepanek, Michiel Otten, Sergei Kuzin and Pascale Ferrage



Outline

Page 2

- IDS contribution to ITRF2013 vs ITRF2008
- Current results
- IDS delivery schedule
- IDS news



IDS Contributors to ITRF2013

Software
NAPEOS
Bernese
GEODYN
GIPSY/OASIS
GIPSY/OASIS
GINS/DYNAMO



DORIS data for ITRF2013

Page 4

Mission	ITRF2008	ITRF2013	Comments
Envisat	Yes	Yes	New Data 2002 to 2007/DOY178
Spot-2	Yes	Yes	Data after 1993 only
Spot-3	Yes	Yes	
Spot-4	Yes	Yes	New data set for 1998
Spot-5	Yes	Yes	New data set including SAA model correction from JM Lemoine, H Capdeville and P Stepanek
TOPEX	Yes	Yes	
Jason-1	No	Optional	New data set including SAA model correction from JM Lemoine and H Capdeville From end of TOPEX (Nov. 2004) to start of Jason-2 (July 2008)
Jason-2		Yes	
Cryosat-2		Yes	
HY-2A		Optional	ACs are free to include or not this mission as long as it does not degrade their solution (2.5 years of data)
Saral		Optional	ACs are free to include or not this mission as long as it does not degrade their solution (6 months of data)



Main features

- Time variable Gravity field: EIGEN-6S2 or GOCO02s (GRACE + GOCE model) + harmonic fit to 4x4 SLR-DORIS time series (Lemoine et al., 2011)
- Atmospheric loading: Not applied, since not all the ACs can take it into account
- Nonconservative force models: updated/improved as result of dedicated study initiated and managed by the IDS Analyis Coordinator

- Troposphere

- gradient estimation by some ACs (2-3/6 ACs)
- Beacon frequency variations: now handled by all the ACs
- Phase center antenna corrections (PCV: Alcatel/Starec): ACs (2 TBC) which can not apply it will not participate to the estimation of the combined scale

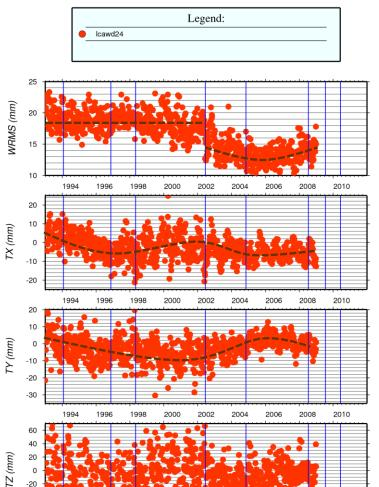


Example of contribution to ITRF2008 (7p)

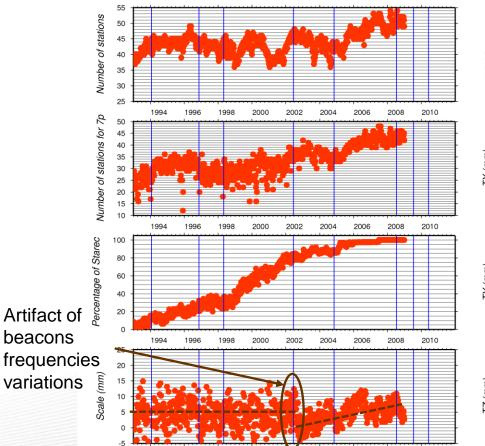
Note: it is results from one AC only

-20 -40 -60

Per week comparaison to ITRF2008



Page 6

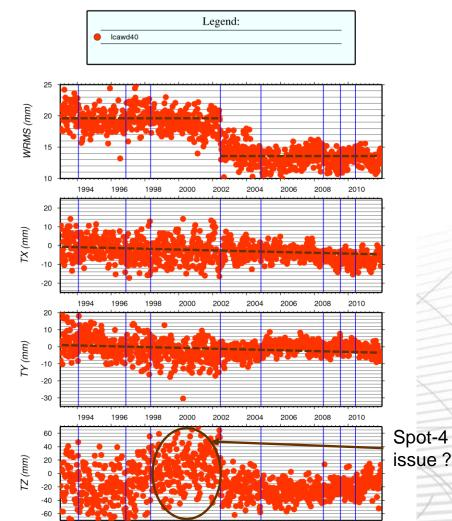




Example of contribution to ITRF2013 (7P)

Note: it is results from one AC only

Per week comparaison to ITRF2008



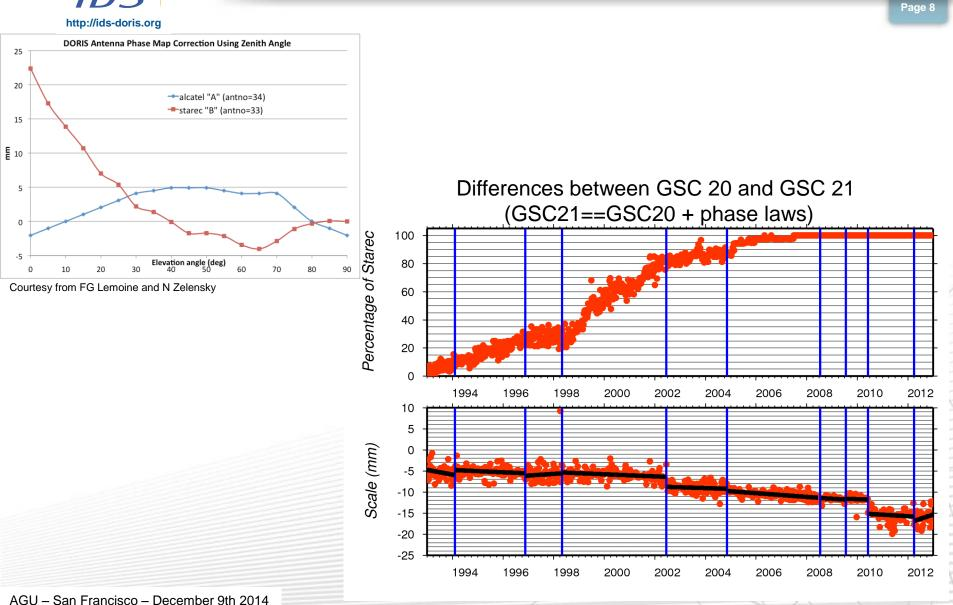
Page 7

Number of stations Number of stations for 7p Percentage of Starec Scale shift (uu) eress ↑ phase laws -5

AGU - San Francisco - December 9th 2014



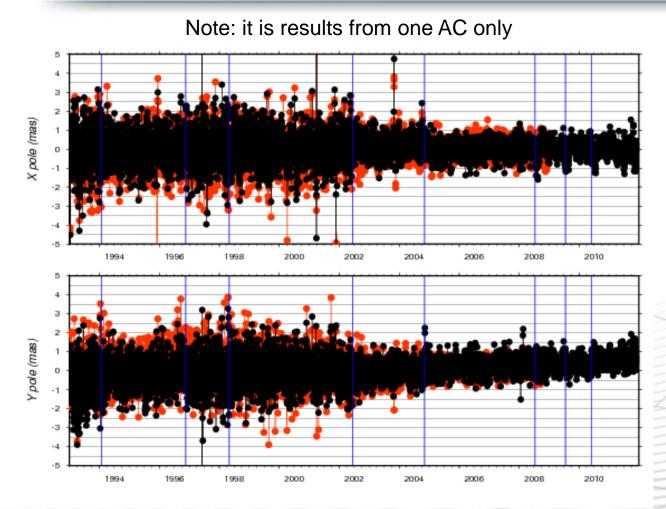
DORIS antennae phase laws scale impact





Example of contribution to ITRF2013 vs 2008 EOPs differences wrt IERS C04 series

Page 9



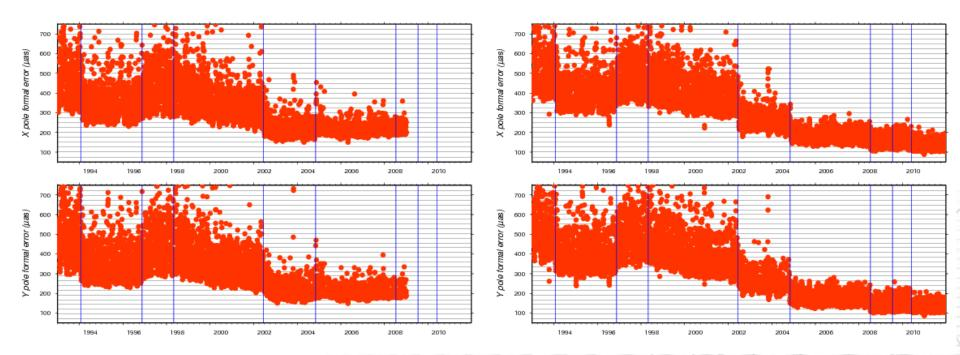
New processing ITRF2013 files replicates results (red=LCA 24 ; black=LCA 40)



Example of contribution to ITRF2013 vs 2008 EOPs Formal Errors

Page 10

Note: it is results from one AC only



Improvements early 2002



ITR2013 IDS Schedule

Page 11

- Mid January 2014: closing date for delivery of ACs contribution to the time period 1993-2012
- February 2014:
 - ACs processing of last quarter of 2013
 - CC processing of 1993-2013
- March 2014: Final delivery to IERS of IDS combination
- After March 2014: Possible new version as soon as the remaining 2 ACs will have included the phase laws.



Summary

Page 12

- For DORIS: 6 Analyses Centers
- Data Span: 1993-2013

Results improved

- When more satellites are available (after 2002.5)
- With new DGXX receivers data (Jason-2, Cryosat-2, HY-2A...)
- With beacon frequency variations included
- With updated satellites macomodels
- Final delivery to IERS in March 2014



IDS News

_


Page 13

• Forthcoming IDS CC new product: stacked solution (positions and velocities) from combined weekly solutions

New version of the IDS web-service

- Include IGS coordinates time series of GNSS stations co-located with DORIS ones
- New network map selection tool

See poster « Interactive visualization tool for station coordinates time series of DORIS and other space geodetic techniques at co-located sites » (G51A-0884) on Friday morning



 IDS invites applications for renewal early 2015 of the IDS Analysis Coordinator position – Submission deadline : ??/??/2014