GOP analysis centre Activity report

Petr Štěpánek

Geodesy Observatory Pecný, Reserch institute of Geodesy, Topography and Cartography

Weekly processing at GOP

1998-2007	delivered until end of February
1995-1997	delivered last week
2008	under processing, planned delivery 1st April

1993-1994 planned delivery 15th April

Missing solutions

Leap second ut1-utc
Day with missing data or maneuvers for all satellites

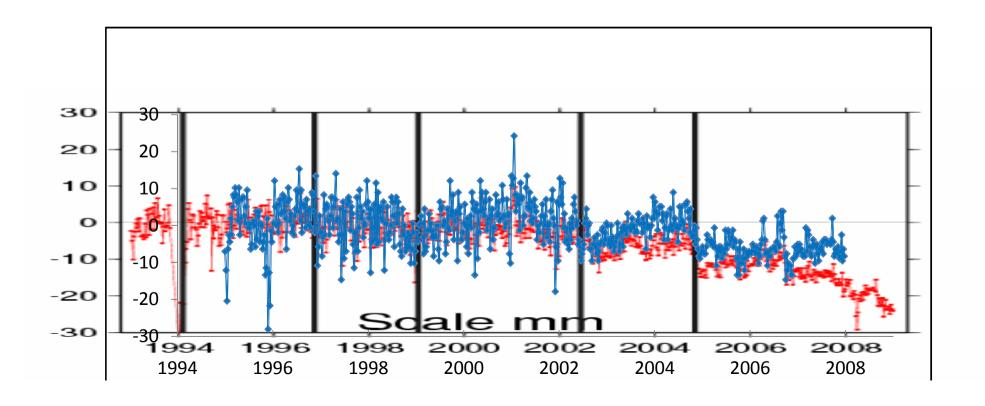
Basic characteristics of GOP solution 31

- -Loose constrained, netw. 10m, pole 500 mas
- -Two steps: single-satellite daily solutions and combination on NEQ level
- -GPT troposphere model with dry GMF as apriori, wet GMF for estimation
- -Orbit modeling based on empirical and stochastic s(along track) estimation

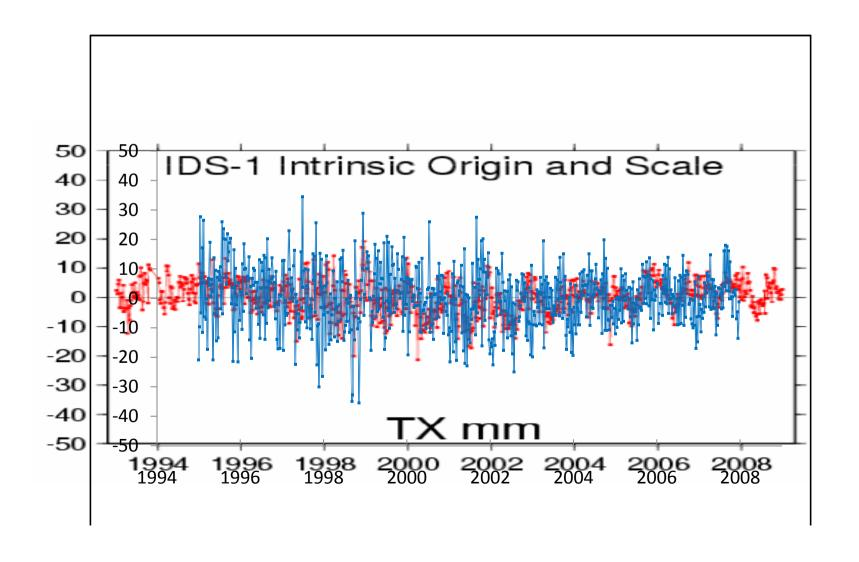
Comparison GOP vs IDS combined solution

- TRF parameters compared
- -IDS comb. Plots from Zuheir Altamimi (RED) used as background
- BLUE graphs corresponds to GOP

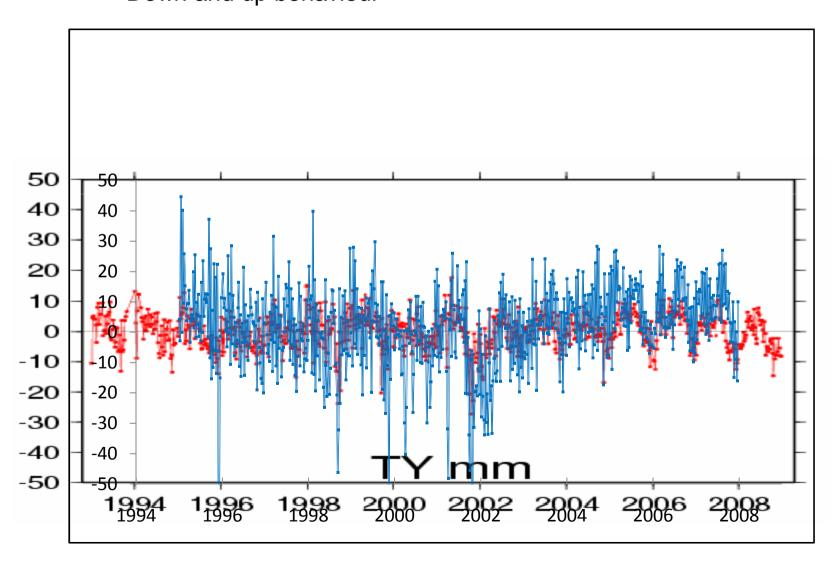
Scale
In 2001-2007 closer to 0
End of Topex – significant change



Tx
Higher variations



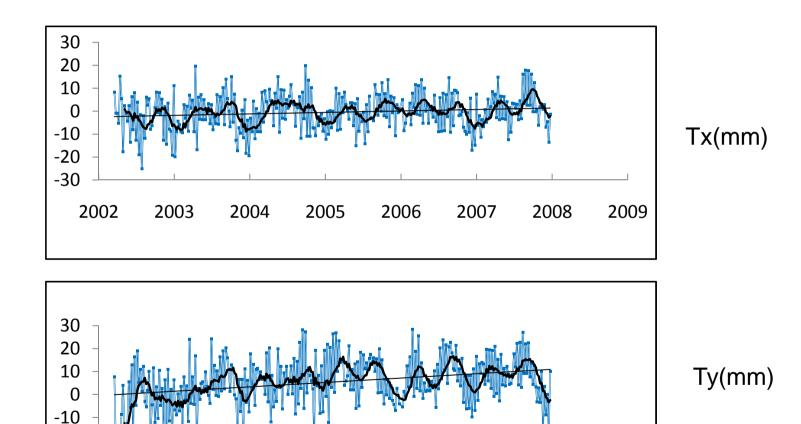
Ty
Higher variations
Down and up behaviour



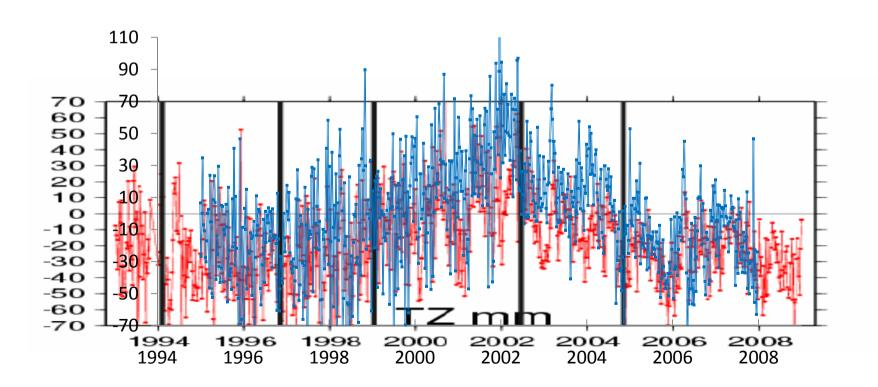
Tx, Ty periodicity

-20 -30

Significant semiannual periodicity at least from 2005 IDS combination and the other AC's solutions - annual Visible on 8 weeks averages (black line)

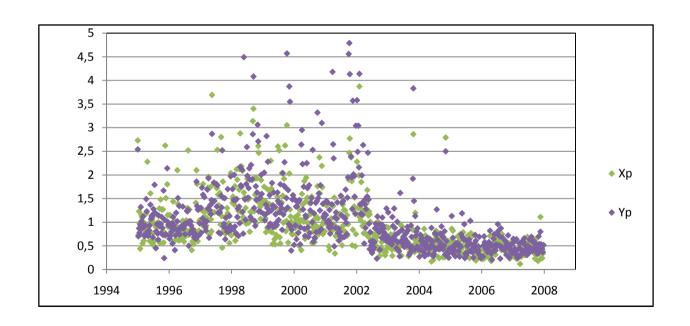


Tz
'up and down' behavior stronger than in IDS combination



Pole comparison

IERS C04 as reference RMS strongly decreased after Envisat and Spot-5 launch RMS around 0.5 mas after 2002



Xp,Yp RMS(mas)

Period September 2001-May 2002

Significantly lower quality of results GOP solution as well as IDS combination Reason of this effect?

